

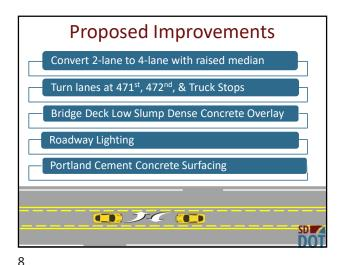
Background Information Structure in 1963 Grading & Interim Surfacing in 1984 PCC Surfacing in 1985 Low Slump Dense Concrete (LSDC) Overlay in 1997 Dowel Bar Retrofit and Pavement Repair in 2004 Joint and Spall repair in 2018

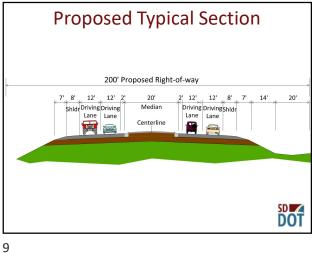
Traffic 2022 Average Daily Traffic (ADT) = 3,871 2042 Projected ADT = 4,931 13.7% Average Truck Traffic


Crash History (2017 to 2021) 59 total crashes • 3 injury Crashes • 56 PDO 7 Access Related crashes near the interchange Statewide Weighted Crash Rate (Urban Principal Arterial) S.D. Highway 34 4.12

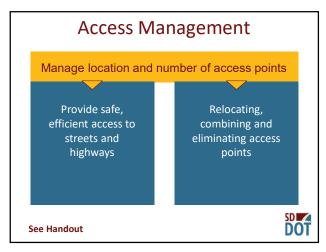
5 6







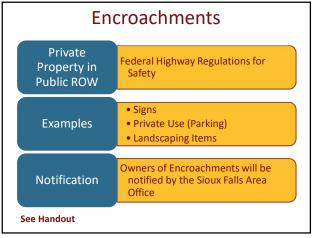


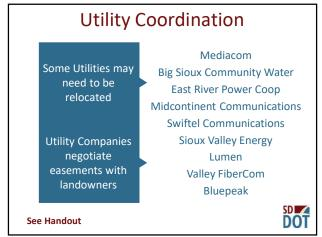


Right of Way (ROW) Existing Width Typically 150 feet Proposed width 200 feet Temporary Easements as needed Purchase additional ROW as needed DOT See Handout

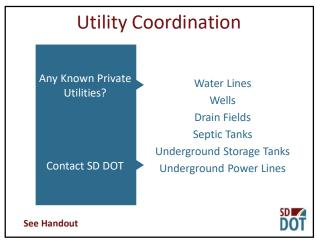
11 12

2





13 14



Environmental, Social and Economic Concerns

This project is being developed in accordance with applicable State and Federal environmental regulations.

- National Environmental Policy Act of 1969 (NEPA), as amended
- Section 106 of the National Historic Preservation Act

See Handout

16

DOT

15

Environmental, Social and Economic Concerns

- Section 404 of the Clean Water Act (Wetland impacts anticipated)
- Section 4(f) of the USDOT Transportation Act of 1966
- Possible Temporary Easement needed at USFWS Moody County WPA
- Access to the WPA will remain open for the duration of the project

See Handout



Environmental, Social and Economic Concerns

- Section 7 of the Endangered Species Act
 The U.S. Fish and Wildlife Service will review the project
 to determine if it will impact the following species that
 are known to occur in Moody County:
- Birds: Red Knot
- Mammals: Tricolored Bat
- Insects: Monarch Butterfly & Dakota Skipper
- Flowering Plants: Western Prairie Fringed Orchid

No impacts anticipated

See Handout

DOT

17 18

J





20

22

Tentative Project Schedule Dependent on Federal Funding Summer Spring 2025 2025 to 2027 Spring 2028 2024 ROW Final Design Construction Acquisition Landowner Meetings Estimated Cost: \$12.5 million DOT

Projects in the Area Reconstruction PCN 0609 & City of Colman Utility Project PCN 080k (2025) Colman Electric S.D. Hwy 34 PCN 0609 & City of Colman Utility Projec (2025) D. Hwy 34 Project om 464th AVE to Begin S.D. Hwy 34 Reconstruction PCN 080K DOT

21



23