Public Meeting

NH 0018(00)425 PCN 06G3 U.S. Highway 18 in Davis

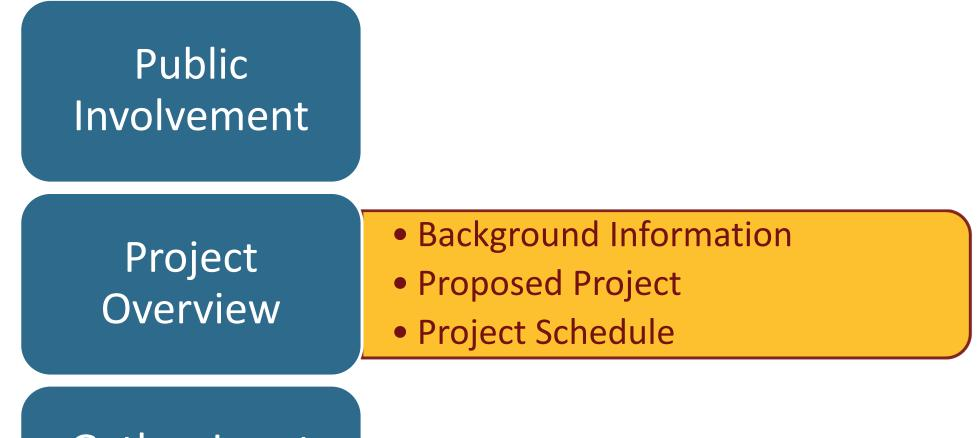
Megan Steever

Road Design Engineer

March 27, 2023

SD

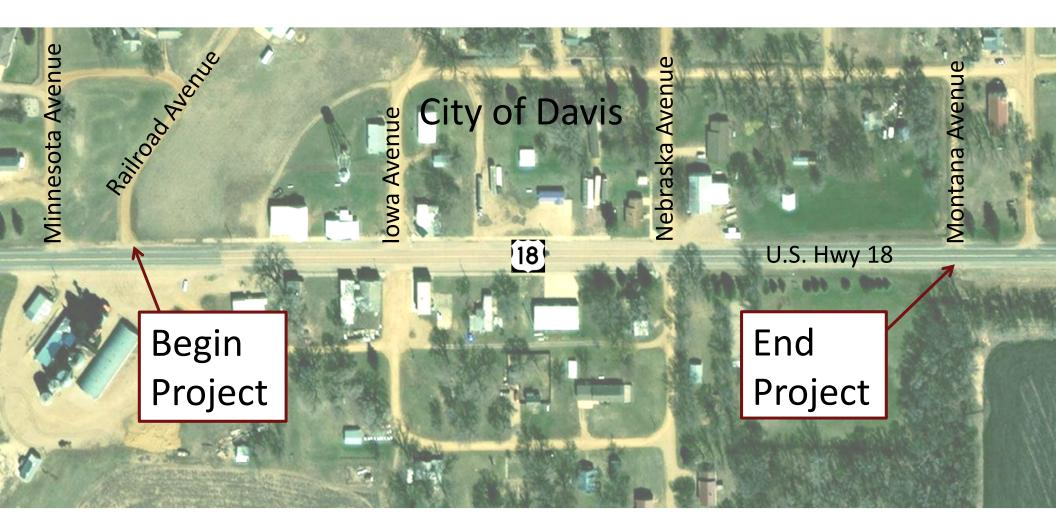
Meeting Purpose



Gather Input and Comments



Project Limits





Background Information

Original Construction 1949

Asphalt Overlay 2001

ADA Curb Ramp 2012

- 0

Traffic

2021 Average Daily Traffic (ADT) = 1,830

- 0

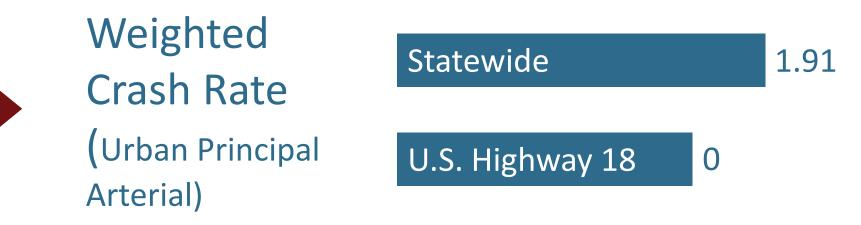
2041 Projected ADT = 3,062

6.3% Average Truck Traffic

Crash History (2017 to 2021)



There were no reported crashes.

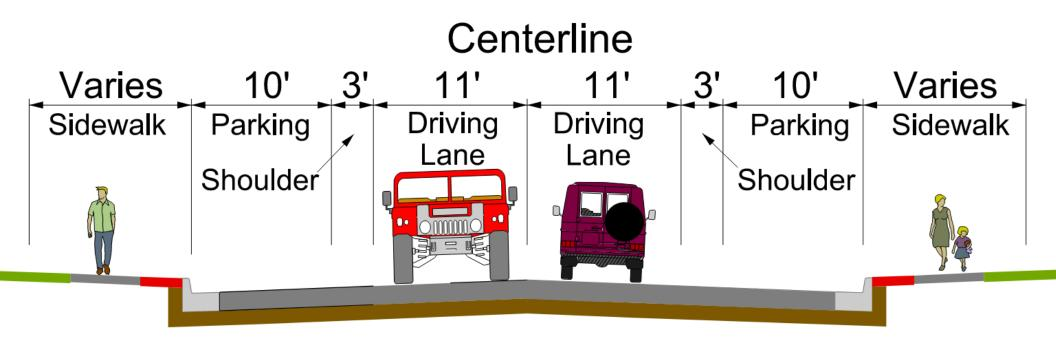


Why We Are Reconstructing





Proposed Typical Section





Roadway Lighting

Replace Poles & Existing Lighting With LED



Access Management

Manage location and number of access points

Provide safe, efficient access to streets and highways Relocating, combining and eliminating access points



Right of Way (ROW)

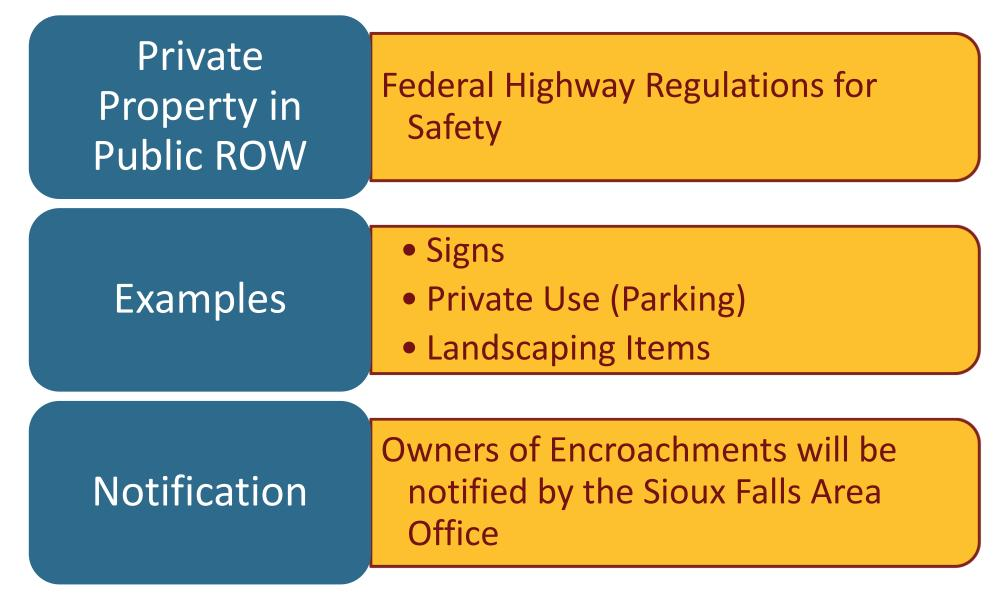
Existing Width Typically 70 feet

Temporary Easements as needed

Purchase additional ROW as needed



Encroachments



Utility Coordination

Some Utilities may need to be relocated

Utility Companies negotiate easements with landowners Bluepeak Southeastern Electric Coop TM Rural Water



Utility Coordination

Any Known Private Utilities?

Contact SD DOT

Water Lines Drain Fields Septic Tanks Underground Storage Tanks Underground Power Lines



Environmental, Social and Economic Concerns

This project is being developed in accordance with applicable State and Federal environmental regulations.

- National Environmental Policy Act of 1969 (NEPA), as amended
- Section 106 of the National Historic
 Preservation Act (No sites impacted)



Environmental, Social and Economic Concerns

- Section 404 of the Clean Water Act (No wetland impacts anticipated)
- Section 4(f) of the USDOT Transportation Act of 1966
- Possible Temporary Easement needed at Howard Olson Park
- Access to the Park will remain open for the duration of the project

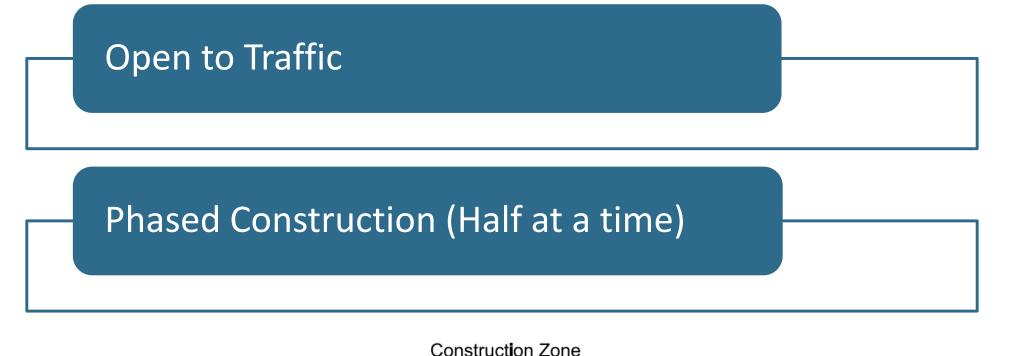


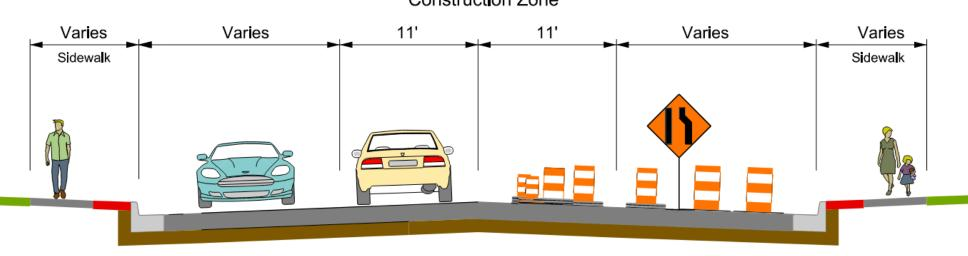
Environmental, Social and Economic Concerns

- Section 7 of the Endangered Species Act
 The U.S. Fish and Wildlife Service will review the project
 to determine if it will impact the following species that
 are known to occur in Turner County:
 - Birds: Red Knot, Whooping Crane
 - Mammals: Northern Long-eared Bat
 - Fish: Topeka Shiner
 - Insects: Monarch Butterfly & Poweshiek Skipperling
 No impacts anticipated



Construction Traffic Control





Landowner Meetings

Landowners adjacent to the project will be contacted individually by SDDOT to schedule a meeting

Discussion Items:

- Driveway locations/widths
- Sidewalk and Curb Ramps
- Fences
- Drainage
- Trees
- Temporary Easements or ROW acquisition
- Private Utilities



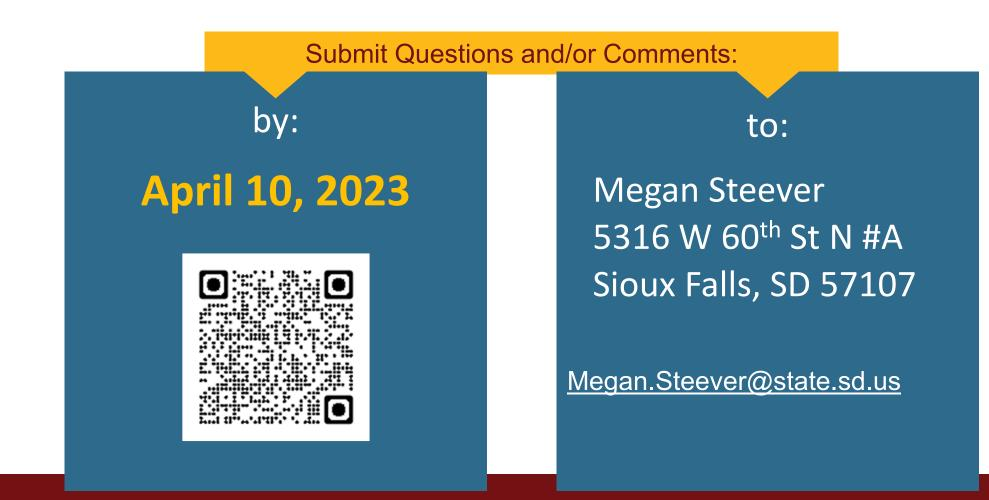
Tentative Project Schedule

Dependent on Federal Funding





Public Input



Public Meeting Information can be found at: <u>https://dot.sd.gov/projects-studies/projects/public-</u> <u>meetings#listItemLink 1885</u>

