

Purpose of the Meeting

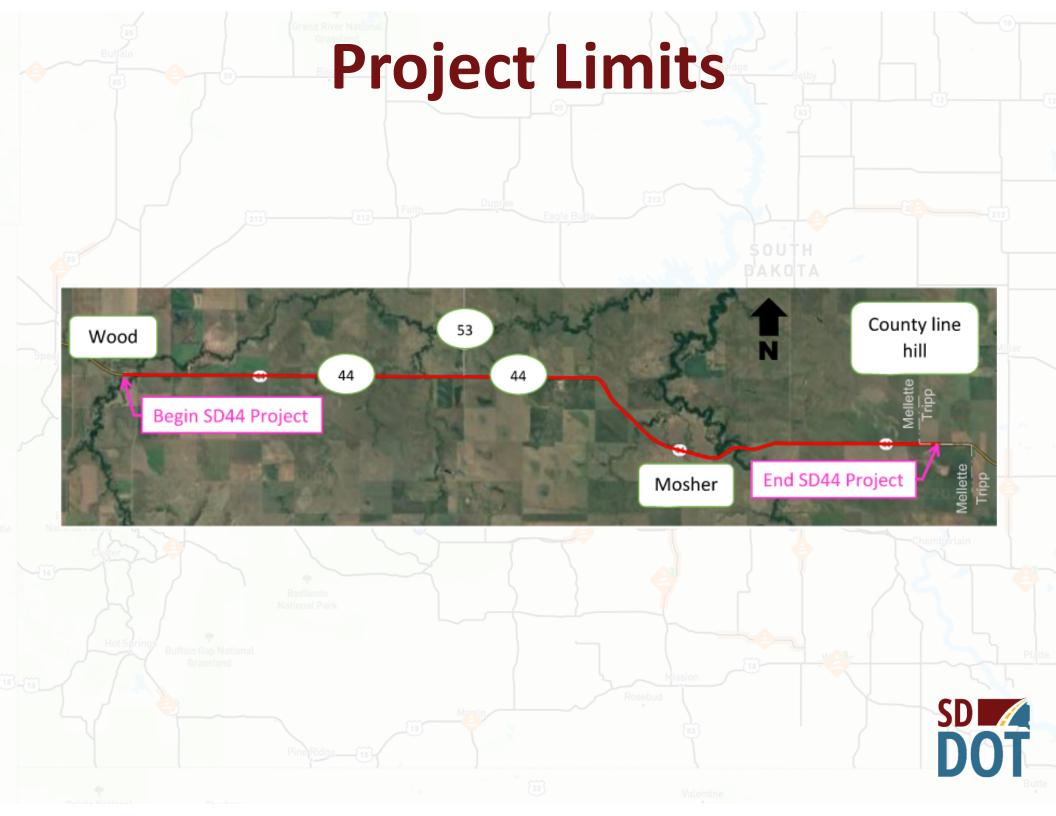
Involve the public in the planning and design process

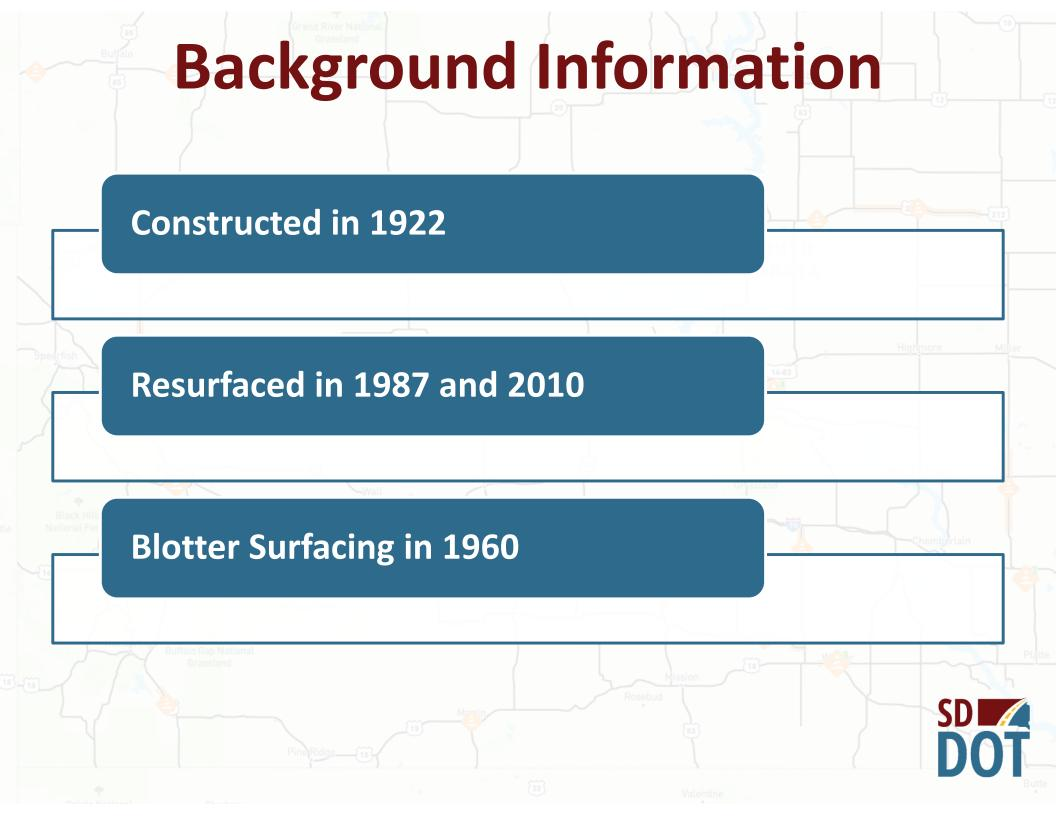
Provide a Project Overview

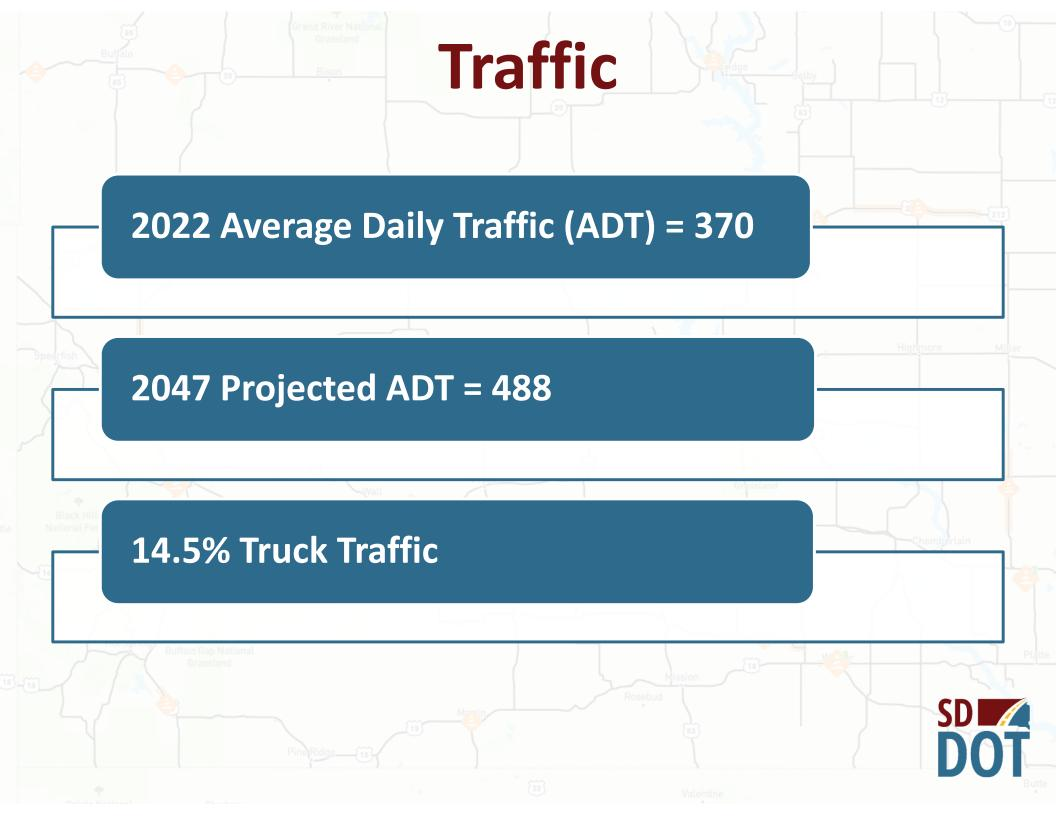
- Background Information
- Proposed Project
- Project Schedule

Gather Input and Comments









Crash History

10 Reported Crashes

- 6 Animal Hit
- 2 Overturn Off Road
- **O** Fatalities

5 Year Period from 2018 to 2022

- Reported Crash Rate = 1.343
- Statewide Weighted
 Crash Rate = 1.81 (crashes per million vehicle miles of travel)

Rural Minor Arterial



Highway Deficiencies

Vertical Curves

Narrow Shoulders – 0 to 4 feet

Surfacing

Structures

Drainage – Pipes and Ditches





Proposed Improvements

Widen Roadway – 6 feet Shoulders

Replace Structure over Oak Creek

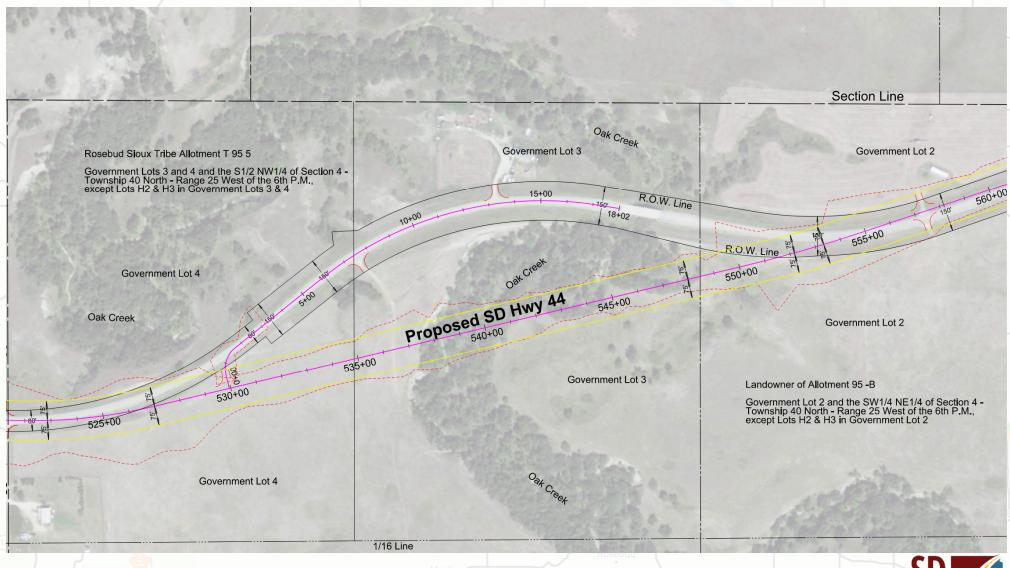
Replace Fence and Culverts

Interim Surfacing





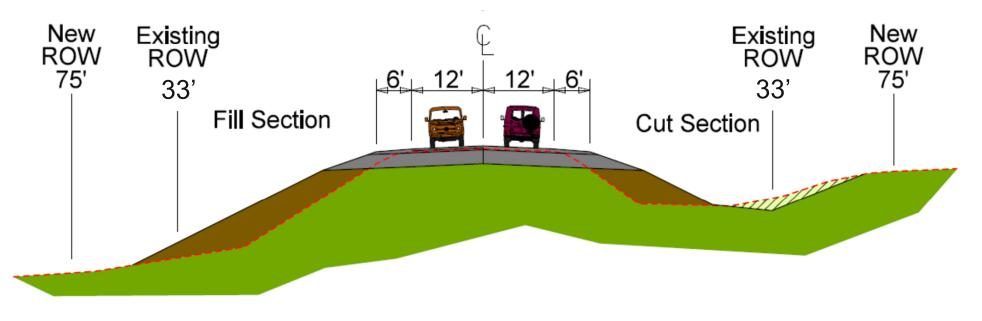
New Alignment for Mosher Bridge





Proposed Typical Section

SD HIGHWAY 44 TYPICAL GRADING SECTION



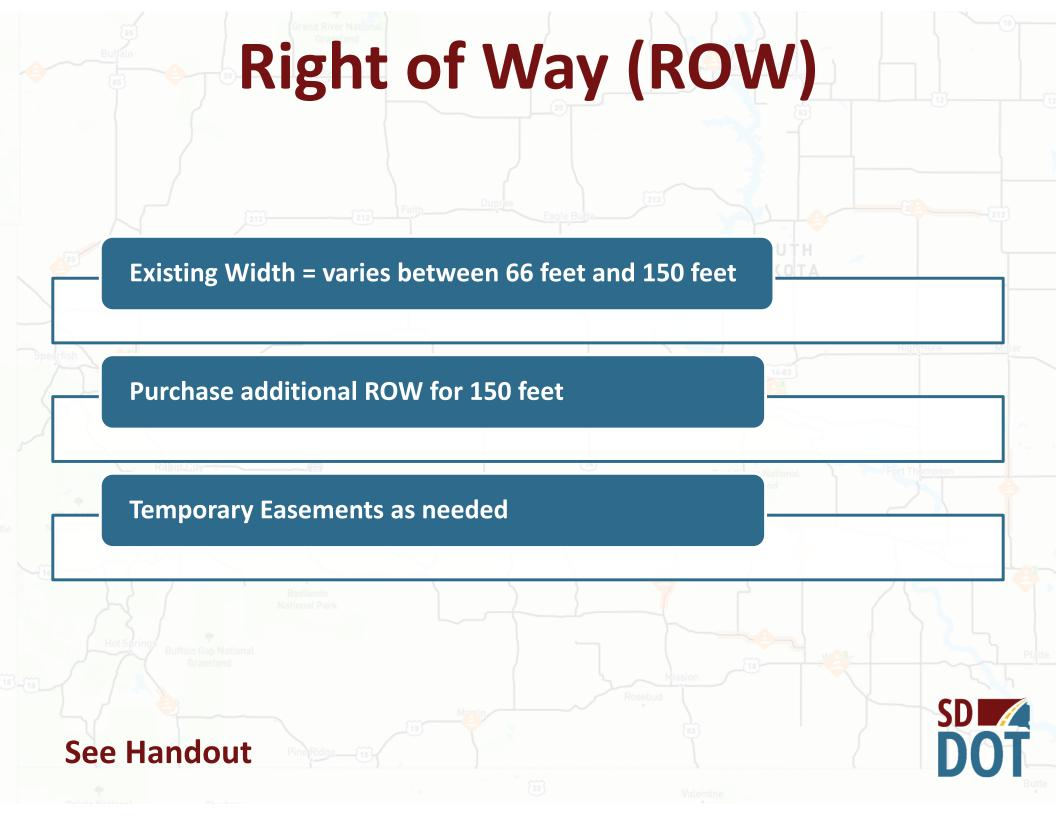


Access Management

Provide safe, efficient access to streets and highways

By limiting the number of direct accesses to major roadways





Encroachments

Private
Property in
Public ROW

Federal Highway Regulations for Safety

Examples

- Signs
- Private Use (Parking)
- Landscaping Items

Notification

Owners of Encroachments will be notified by the Winner Area Office



Utility Coordination

Some Utilities may need to be relocated

Utility Companies negotiate easements with landowners

See Handout

Golden West Telecommunications

Tripp County Water District

Cherry Todd Electric Cooperative, Inc.



Utility Coordination

Any Known Private Utilities?

Water Lines

Drain Fields

Septic Tanks

Underground Storage Tanks

Underground Power Lines

Contact SD DOT



ENVIRONMENTAL, SOCIAL, & ECONOMIC CONCERNS

Section 4(f) Property

Project action will include all possible planning to avoid and minimize harm to publicly owned parks, recreational areas, wildlife & waterfowl refuge, or public & private historical sites. An evaluation of possible project effects on 4(f) properties will be done with project.

Section 106

Section 106 of the National Historic Preservation Act requires Federal actions to take into account the effects of project undertakings on historic properties.

Contaminated Materials

Project undertaking will take into account contaminated soils with relation to existing above ground and underground storage tanks within or adjacent to the project's area of potential effect.

ENVIRONMENTAL, SOCIAL, & ECONOMIC CONCERNS

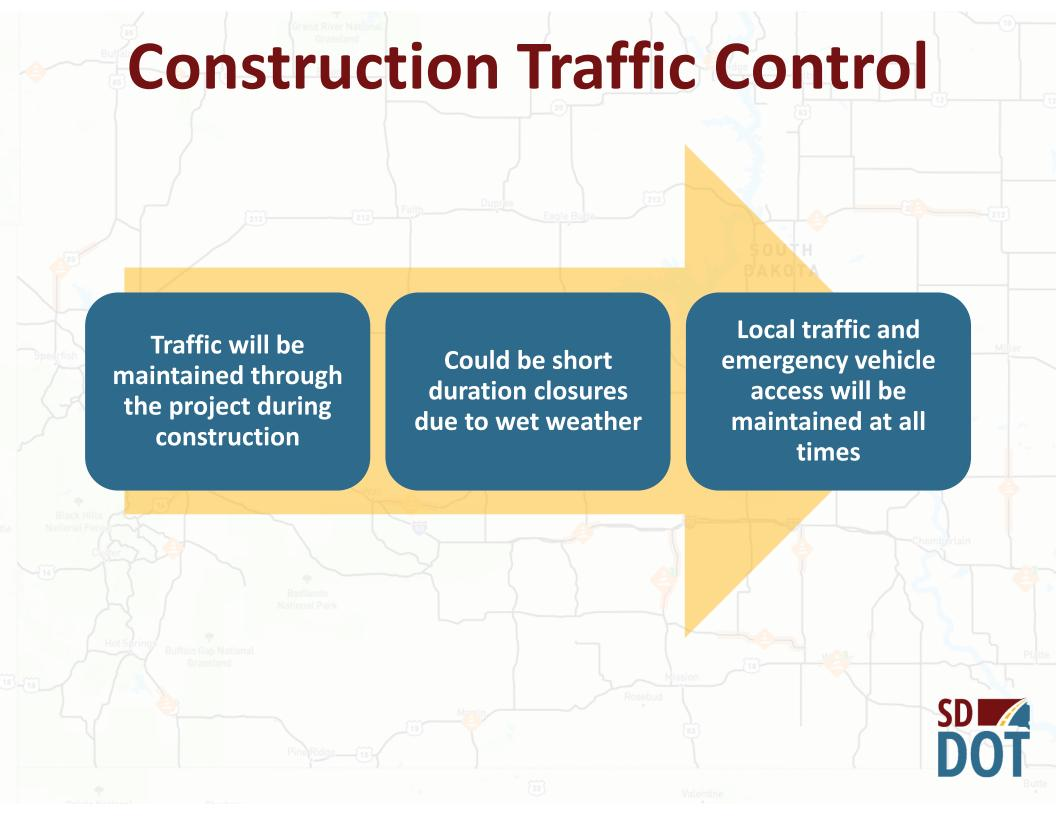
Threatened & Endangered Species

- Red Knot and Whooping Crane (birds)
- Northern Long-Eared Bat and Tricolored Bat (mammals)
- Western Prairie Fringed Orchid (plant)
- Monarch Butterfly (insect)

Wetlands

Federal regulations require that unavoidable wetland impacts caused by highway construction be mitigated. If you are interested in creating or restoring wetlands on your property, please complete the Wetland Mitigation Registry Form in the handouts.





Landowner Meetings

Spring 2024

Landowners adjacent to the project will be contacted individually by SDDOT to schedule a meeting

Discussion Items

Driveway locations/widths

Fences

Drainage

Trees

Temporary Easements or ROW acquisition



Tentative Project Schedule

Dependent on Federal Funding

Spring 2024
Landowner
Meetings

2024 Final Design

2025-2026 ROW Acquisition

2027Construction



Projects in the Area



- Full Depth Reclamation, AC Surfacing, Modify Intersection, Pipe Work 2024
- Grading and Interim Surfacing in 2028
- Grading, Gravel Surfacing in 2028
- Grading, Interim Surfacing, Structure Replacement in 2027
- Asphalt Concrete Surfacing in 2029



Questions or Comments

by: Jan. 19, 2024

submit to:

Scott Rabern

Office of Road Design

South Dakota Department of Transportation

700 East Broadway Avenue

Pierre, South Dakota 57501

(605) 773-3452

Scott.Rabern@state.sd.us

website:

https://dot.sd.gov/projects-studies/projects/public-meetings#listItemLink 1936



