Public Meeting

S.D. Highway 47 and S.D. Highway 249 in Fort Thompson and Intersection of S.D. Highway 249 and S.D. Highway 34

Mark Malone, PE

SDDOT Road Design

June 14, 2023

SD

Purpose of the Meeting

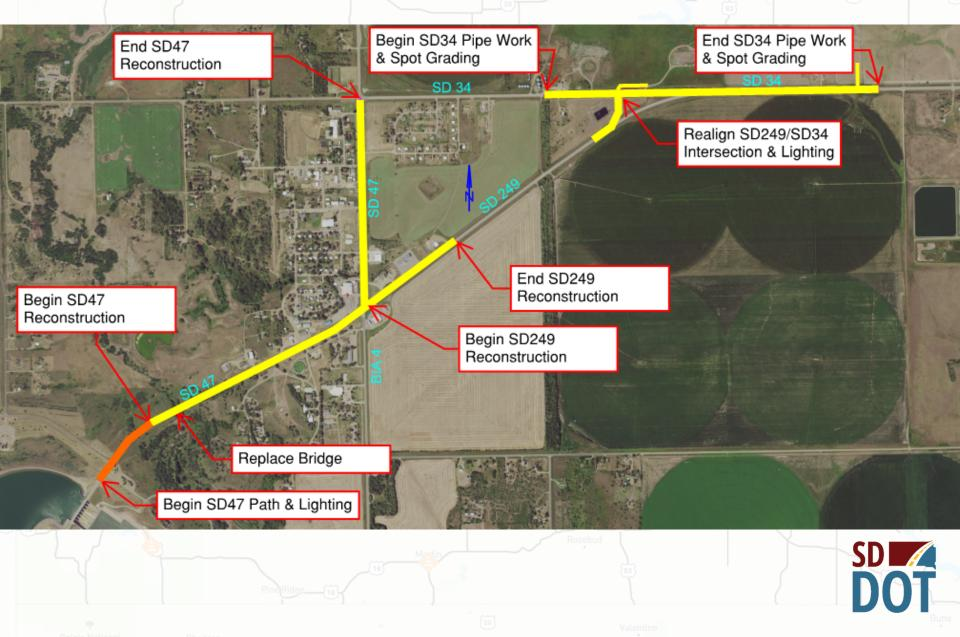
Involve the public in the planning and design process

Provide a Project Overview

- Background Information
- Proposed Project
- Safety Enhancements

Gather Input and Comments

Project Limits







Traffic

	(ADT)		
SD47 North/South 2	2,167	2,592	10.2%
SD47 East/West 1	1,426	1,705	6.2 %
SD249 5	520	622	14.7%
SD34 5	565	676	23.5%



Crash History

1 Reported Crash

• Impact Bridge Guardrail

O Fatalities

5 Year Period from 2015 to 2019

• All Crashes are NOT being reported to the State

 Data not indicative of current highway safety

SD

Caution

Why We Are Reconstructing



Proposed Improvements

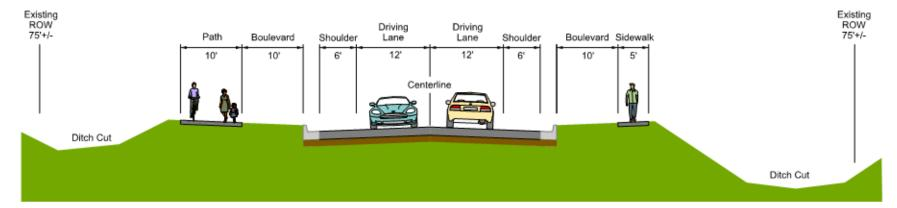


Proposed Improvements

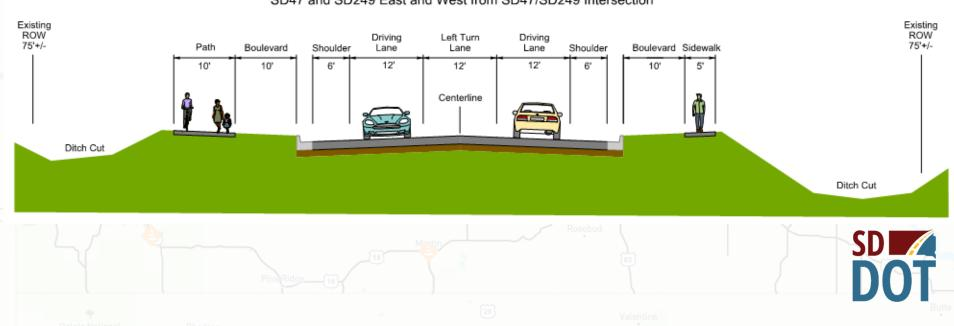


Proposed Typical Section

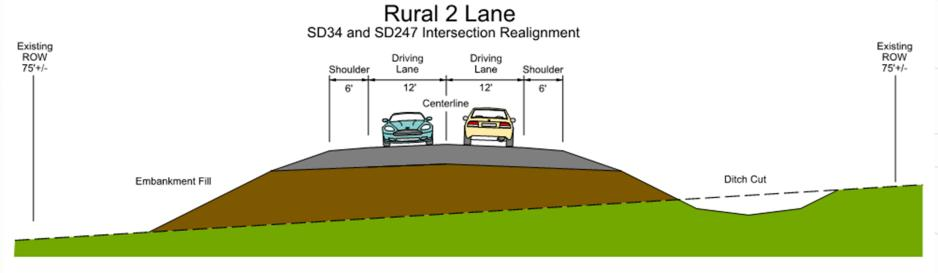
Urban 2 Lane SD47 and SD249 in Fort Thompson

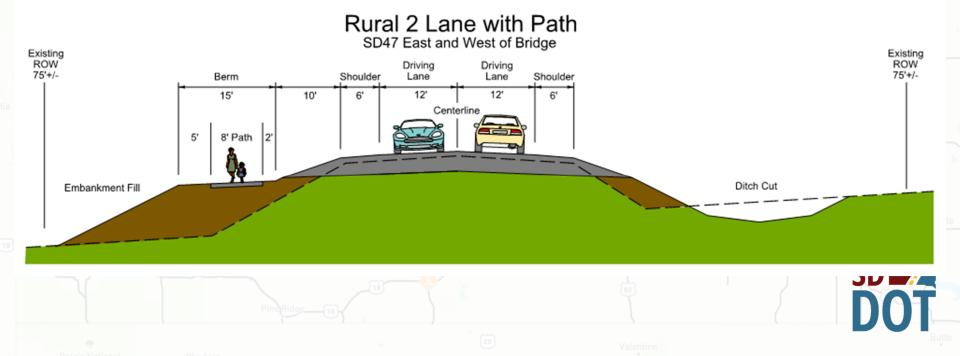


Urban 3 Lane with Center Turn Lane



Proposed Typical Section





Proposed Pedestrian Facilities

en

Pedestrian Crossings

Marked

SD 47

New 8' Wide Path

New 10' Wide Path

New 5' Wide Sidewalk

Roadway Lighting

SD

Replace Existing Lighting & Add New

Current Proposed Highways 47 and 249 Intersection



Retain 4-Way Stop Signs with Red Flashing Beacon
 Retain Left Turn Lanes (East & West)



Alternative Requested

SD 47



Lode Star Casino

Dakotamart

SD 249



SD 47

Why Roundabout?



Roundabout Safety

Slower Traffic = Reduce Crash Severity and Quantity

Crash Reductions: Fatal – 90%; Injury – 76%; Total – 35%

Safer for Peds: 40% less Crashes

Access Management

Manage location and number of access points

Provide safe, efficient access to streets and highways Relocating, combining and eliminating access points

SD

Right of Way (ROW)



Encroachments



Utility Coordination

Some Utilities may need to be relocated

Utility Companies negotiate easements with landowners Crow Creek Water Central Electric Coop Midstate Communications US Army Corps of Engineers

Utility Coordination

Any Known Private Utilities?

Contact SDDOT

Water Lines Drain Fields Septic Tanks Underground Storage Tanks Underground Power Lines

Environmental, Social and Economic Concerns

This project is being developed in accordance with applicable State and Federal environmental regulations.

- National Environmental Policy Act of 1969 (NEPA), as amended.
- Section 106 of the National Historic
 Preservation Act (No historic or archaeological sites will be impacted by the project)

Environmental, Social and Economic Concerns

 Section 404 of the Clean Water Act (No wetlands will be impacted by the project)

 Section 4(f) of the USDOT Transportation Act of 1966 (Wagner City Park is a Section 4(f) resource.
 No permanent impact to the Park by the project)

Environmental, Social and Economic Concerns

Section 7 of the Endangered Species Act
 The U.S. Fish and Wildlife Service will review the project
 to determine if it will impact the following species that
 are known to occur in BuffaloCounty:

- Birds: Least Tern, Piping Plover, Red Knot & Whooping Crane
- Mammals: Northern Long-Eared Bat
- Insects: Dakota Skipper, Poweshiek Skipperling

No impacts are anticipated to these species by the project.

Construction Traffic Control

1 year Partial Detour Open to Traffic when possible Phased Construction Width Restriction Slower Traffic – expect Delays

DOT

Landowner Meetings

Landowners adjacent to the project will be contacted individually by SDDOT to schedule a meeting

Discussion Items:

- Driveway locations/widths
- Sidewalk and Curb Ramps
- Fences
- Drainage
- Trees

Temporary Easements or ROW acquisition

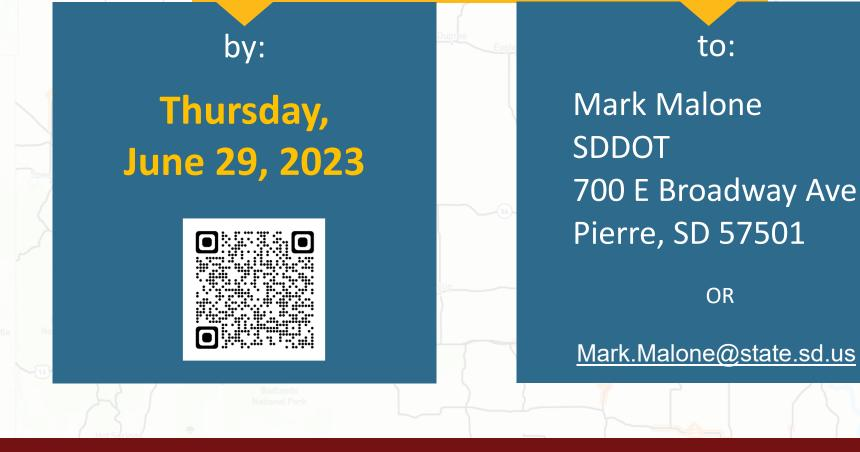
Tentative Project Schedule

Dependent on Funding and Intersection Option Selected



Public Input

Submit Questions and/or Comments:



Public Meeting Information can be found at: https://dot.sd.gov/projects-studies/projects/public-meetings#listItemLink 1590

