

Purpose of the Meeting

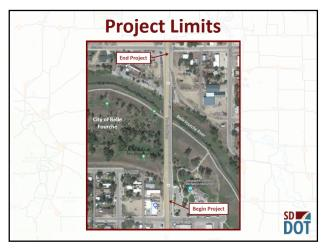
Involve the public in the planning and design process

Provide a Project Overview

Background Information
Proposed Project
Project Schedule

Gather Input and Comments

2



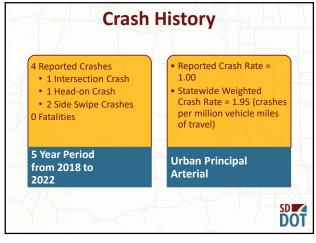
Traffic

2022 Average Daily Traffic (ADT) = 8,751

2044 Projected ADT = 13,512

10.3% Average Truck Traffic

3

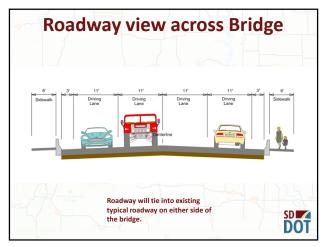


Why We Are Reconstructing

End of Bridge's Useful Service Life –
Built in 1958

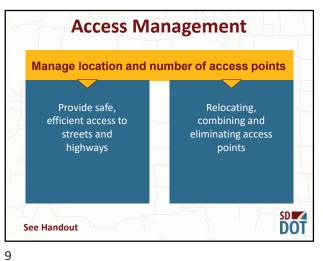
5





8

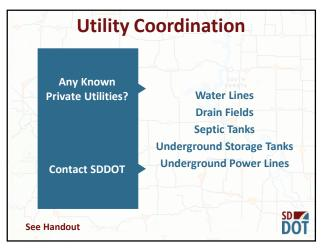
10



Right of Way (ROW) Existing Width varies 80-200 feet Purchase additional ROW as needed Temporary Easements as needed for construction DOT See Handout

Encroachments Private Federal Highway Regulations for **Property in** Safety **Public ROW Examples** • Private Use (Parking) Landscaping Items Owners of Encroachments will be **Notification** notified by the Belle Fourche Area Office SD DOT See Handout

Utility Coordination Some Utilities may need to be City of Belle Fourche relocated **Black Hills Energy** Blue Peak/Vast **Montana Dakota Utilities Utility Companies** negotiate Midco easements with landowners DOT **See Handout**



Environmental, Social and
Economic Concerns

This project is being developed in accordance with applicable State and Federal environmental regulations.

National Environmental Policy Act of 1969 (NEPA), as amended.

Section 106 of the National Historic Preservation Act requires Federal actions to take into account the effects of project undertakings on historic properties.

13 14

Environmental, Social and
Economic Concerns

Section 404 of the Clean Water Act (The project is being reviewed to determine avoidance, minimization measures. Federal regulations require that unavoidable wetland impacts caused by highway construction be mitigated.)

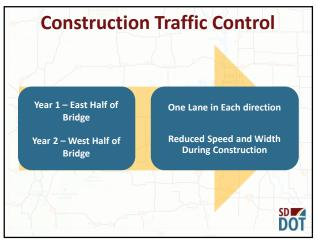
Section 4(f) of the USDOT Transportation Act of 1966 (Project action will include all possible planning to avoid and minimize harm to publicly owned parks, recreational areas, wildlife & waterfowl refuges, or public & private historical sites. An evaluation of possible project effects on the Belle Fourche River Walk is being done with this project, which SDDOT anticipates will result in a De Minimis impacts to resources.)

Environmental, Social and
Economic Concerns

- Section 7 of the Endangered Species Act
The U.S. Fish and Wildlife Service will review the project to determine if it will impact the following species that are known to occur in Charles Mix County:
- Birds: Red Knot
- Mammals: Northern Long-Eared Bat
No impacts are anticipated to these species by the project.

16

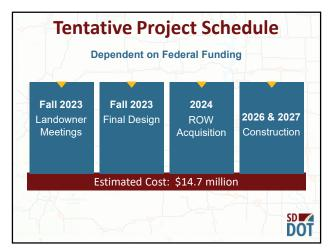
15



Detour route for over-width traffic on US Hwy 85 through Belle Fourche during construction

17 18





19 20





21 22